4 Year Crop History



Owner/Operator:

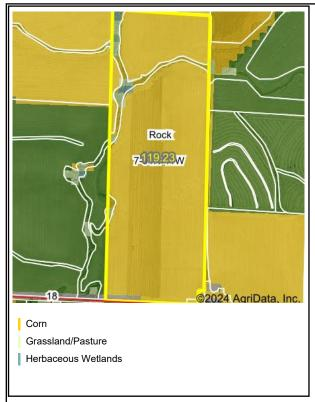
Address:

Address:

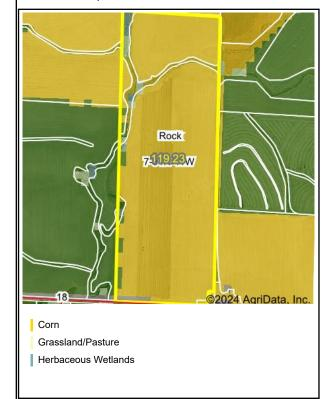
Phone: Acct. #:

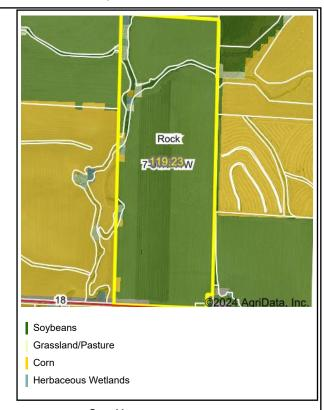
Crop Year:

Crop Year:



Crop Year:



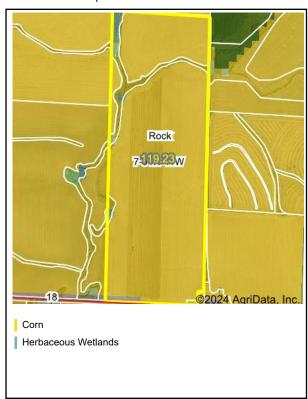


Date:

Farm Name:

Field ID:

Crop Year:



Boundary Center: 42° 42' 42.55, -95° 44' 0.7

State: IA County: Cherokee

Legal: 7-91N-41W Twnshp: Rock



provided by USDA National Agricultural Statisti

