4 Year Crop History



Owner/Operator:

Address:

Farm Name:

Address:

Field ID:

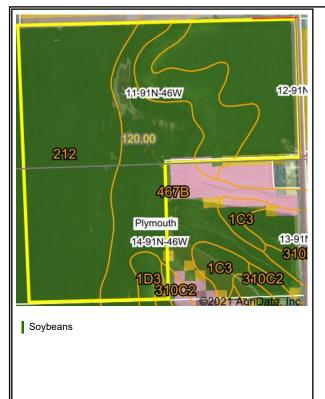
Phone:

Acct. #:

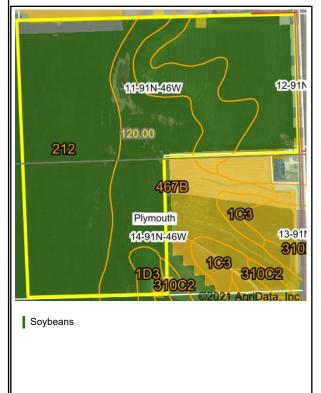
Date:

Crop Year:

Crop Year:

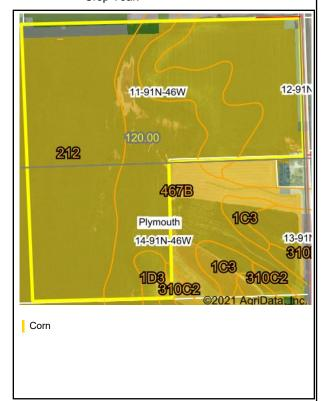


Crop Year:



11-91N-46W 12-91N 120.00 212 103 103 103 310C2 ©2021 AgriData, Inc.

Crop Year:



Map Center: 42° 42' 19.46, -96° 14' 22.42

State: IA County: Plymouth
Legal: 14-91N-46W Twnshp: Plymouth



vided by USDA National Agricultural Statistics S

