## **4 Year Crop History**

BACI COMPANY, ME Owner/Operator:

Address:

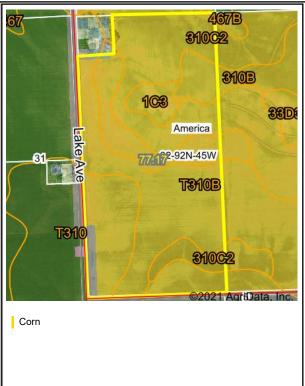
: Farm Name:

Address: Field ID:

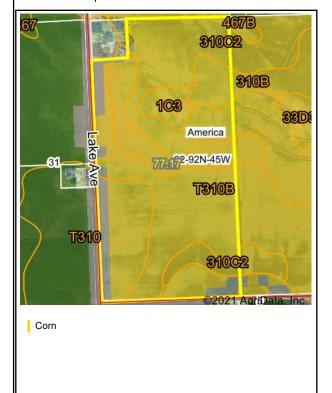
Phone: Acct. #:

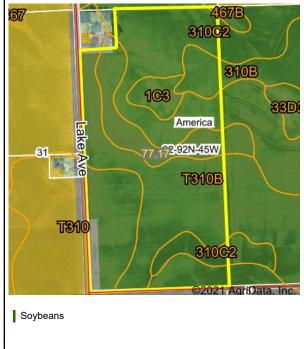
Crop Year:

ar: Crop Year:



Crop Year:





Date:

Crop Year:



Soybeans

Map Center: 42° 44' 19.93, -96° 11' 33.57

State: IA County: Plymouth
Legal: 32-92N-45W Twnshp: America



2008 Crop data provided by USDA National Agricultural Statistics S

