4 Year Crop History



Owner/Operator:

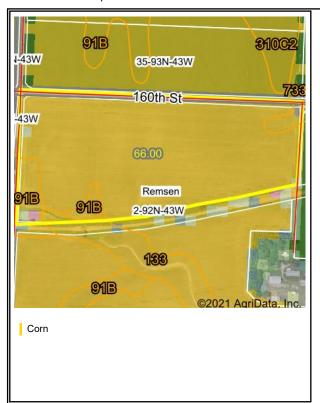
Address: Farm Name:

Address: Field ID:

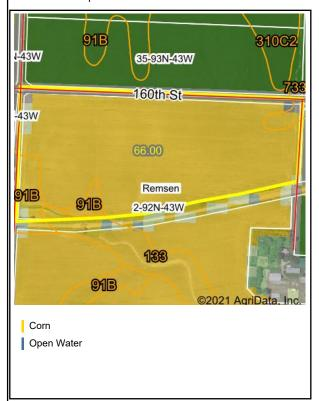
Phone: Acct. #:

Crop Year:

Crop Year:



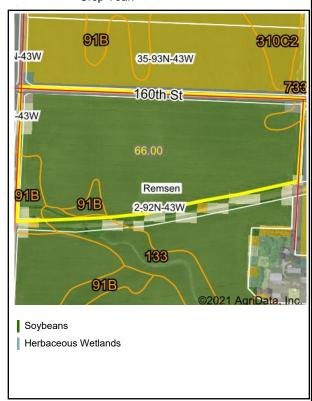
Crop Year:



91B 310C2 35-93N-43W 788 160th-St 788 91B 2-92N-43W 91B 2-92N-43W Soybeans

Date:

Crop Year:



Map Center: 42° 49' 6.74, -95° 53' 38.35

State: IA County: Plymouth
Legal: 2-92N-43W Twnshp: Remsen



vided by USDA National Agricultural Statistics S

